Appendix 6: Application Form

EMKHIWENI SUBSTATION AND 400KV LINE FROM EMKHIWENI SUBSTATION TO SILIMELA

Application Form for Environmental Authorisation

April 2018

Prepared for: Eskom Holdings SOC Ltd

Original Document





APPLICATION FORM FOR ENVIRONMENTAL AUTHORISATION

	(For official use only)	
File Reference Number: NEAS Reference Number: Date Received:	DEA/EIA/	
Application for authorisation in terms	of the National Environmental M	anagement Act, 1998 (Act No. 107
of 1998), (the Act) and the Environme	ental Impact Assessment Regula	illions, 2014 (the Negulations)
of 1998), (the Act) and the Environme		
of 1998), (the Act) and the Environme		

Kindly note that:

- This application form is current as of 1 April 2016. It is the responsibility of the applicant to ascertain
 whether subsequent versions of the form have been published or produced by the competent
 authority.
- The application must be typed within the spaces provided in the form. The sizes of the spaces provided are not necessarily indicative of the amount of information to be provided. Spaces are provided in tabular format and will extend automatically when each space is filled with typing.
- 3. Where applicable black out the boxes that are not applicable in the form.
- The use of the phrase "not applicable" in the form must be done with circumspection.
- This application must be handed in at the offices of the National Department of Environmental Affairs where the Minister is the competent authority in respect of the application.
- No faxed or e-mailed applications will be accepted. An electronic copy (in the form of a CD) of the signed application form must be submitted together with two hardcopies (one of which must contain the original signatures).
- Unless protected by law, all information filled in on this application form may become public information on receipt by the competent authority.
- Should a specialist report or report on a specialised process be submitted at any stage for any part
 of this application, the terms of reference for such report and declaration of interest of the specialist
 must also be submitted.
- 9. Proof of payment must accompany this application. The application will not be processed without proof of payment unless one of the exclusions provided for the Fee Regulations (Fees for consideration and processing of applications for environmental authorisations and amendments thereto Government Notice No.141, published on 28 February 2014) is applicable AND such information in section 1 of this application form has been confirmed by this Department.

Departmental Details

The application must be addressed to the Chief Directorate: Integrated Environmental Authorisations at:

Postal address:

Department of Environmental Affairs

Attention: Director: Integrated Environmental Authorisations

Private Bag X447

Pretoria 0001

Physical address:

Department of Environmental Affairs

Attention: Director: Integrated Environmental Authorisations

Environment House 473 Steve Biko Road

Arcadia Pretoria

Queries must be addressed to the contact below:

E-mail: EIAAdmin@environment.gov.za

Please note that this form <u>must</u> be copied to the relevant provincial environmental <u>department/s</u>.

View the Department's website at http://www.environment.gov.za/ for the latest version of the documents.

1. PROOF OF PAYMENT

Applicants are required to tick the appropriate box below to indicate that e	either proof of payment is
attached or that, in the applicant's view, an exclusion applies. Proof and a	motivation for exclusions
must be attached to this application form in Appendix 1.	

Proof of payment attached as Appendix 1	
Exclusion applies	\Box

An applicant is excluded from paying fees if:

The activity is a community based project funded by a government grant; or The applicant is an organ of state.

TYPE OF EXCLUSION	Tick where applicable. Proper motivation must be attached to the application
The activity is a community based project funded by a government grant	
The applicant is an organ of state	✓

FEE AMOUNT	Fee
Application for an environmental authorisation for which basic assessment is required in terms of the Environmental Impact Assessment Regulations	R2 000
Application for an environmental authorisation, for which S&EIR is required in terms of the Environmental Impact Assessment Regulations	R10 000

Department of Environmental Affairs' details for the payment of application fees:

Payment Enquiries:	
Tel: 012 399 9119	
Email: eiafee@environment.gov.za	
Banking details:	
ABSA Bank	
Branch code: 632005	
Account number: 1044 2400 72	
Current account	tratical and a solution of the
Reference number : Reference number to be provided in the specific format ind	icating centre point coordinates
of site in decimal degrees to 5 or 6 decimal places: latitude/longitude	
eg33.918861/18.423300	
Proof of payment must accompany the application form: Indicate reference num	ber below.
Tax exemption status:	
Status: Tax exempted	
Reference number:	

2. PROJECT DESCRIPTION

Please provide a detailed description of the project.

Project Background

Nemai Consulting was appointed by Eskom in 2009 to undertake the EIA as part of the 2006 EIA Regulations for the following projects:

 Construction of the Rockdale B Substation (now referred to as Emkhiweni Substation), with 2x500MVA 400/132kV transformers: and

Construction of the Rockdale B to Wolwekraal 400kV line (now referred to as the Emkhiweni Substation to Silimela 400kV line).

The projects were authorised in May 2011 (Emkhiweni Substation) and July 2011 (Emkhiweni-Silimela 400kV line). Eskom has decided to proceed with the construction of Emkhiweni-Silimela 400kV line (which is approximately 80kms) however the previous Record of Decision (RoD) has lapsed. Therefore Nemai Consulting are undertaking a new application for Environmental Authorisation (EA) as part of the 2014 EIA Regulations, as amended (07 April 2017).

Project Motivation

There are two transmission subsystems in the Mpumalanga and Limpopo Provinces, these are known as "Highveid North West" and "Lowveld North". These subsystems are interconnected and are currently experiencing several problems:

- The lines in the study area are heavily loaded, i.e. if maintenance is required or there is a fault
 on the line the remaining lines may exceed their thermal limits, as a result load shedding would
 become necessary;
- The transfer capacity is insufficient;
- An existing substation called Rockdale reached its firm capacity in 2007;
- The distribution network supplied by the Vulcan substations is passing through a burning ground and the network is falling, therefore these lines need to be diverted to other supply sources;
- The distribution network in the Marble Hall area is experiencing low voltage problems; and
- The Proposed Steelpoort (Tubatse) Pumped Storage Scheme requires Transmission network strengthening.

To combat these problems, several phased projects for which environmental assessments have been authorised, have been undertaken and include:

- Mokopane to Wolwekraal 400kV power line and associated secondary infrastructure;
- Steelpoort to Wolwekraal 400kV power line and associated secondary infrastructure; and
- Wolwekraal substation and associated secondary infrastructure.

Once these projects are implemented the following would have been achieved:

- 1. The network security will be improved;
- 2. Capacity for future load increases would be created; and
- 3. Eskom's revenue would be increased.

Project Description

The distribution network in the Marble Hall area is supplied from the Simplon substation, this network is currently experiencing low voltage problems. In future the Simplon and Rockdale substations will supply additional power to the network, however this additional power cannot be supported by the existing network without violating its operational limits.

The Emkhiweni Substation and Emkhiweni-Silimela 400kV Line provides the means to support the additional power supply within operational limits.

Rockdale is an existing substation located to the southwest of Middleburg near the N11. The transmission lines that feed into it are the two Arnot – Rockdale 275kV lines. The firm capacity at the Rockdale substation is 500MVA and was exceeded in 2007. The new loads at the substation cannot be accommodated without violating the loading conditions of the transformers, which are 45 years old. The existing Rockdale substation also does not have the correct busbar arrangement. If a single transformer is lost, load shedding would be necessary. If a transformer needs to be maintained then this would also result in load shedding. Additional power demands are expected for the Rockdale substation, however due to the abovementioned problems these cannot be accommodated.

The proposed solution is the construction of a new substation near to the existing Rockdale substation. This proposed new substation would be known as Emkhiweni and it would serve the following purpose:

- De-load the Rockdale and Vulcan substations;
- Create capacity at the existing substations:
- Cater for new loads; and
- Improve the reliability in the Middleburg area.

Project Location

The proposed activity entails the construction of a 400kV power line from the Middelburg area in the south to the Marble Hall/Wolwekraal area in the north. The proposed line originates at the Wolwekraal Substation, which is situated approximately 13km to the southeast of Marble Hall (Limpopo Province) on the Farm Loskop Noord No. 12 JS and runs south-eastwards. The line terminates at the proposed Emkhiweni Substation within Mpumalanga. Refer to Figure 1 for a locality map. The proposed development falls within the Steve Tshwete Local Municipality (LM), Elias Motsoaledi LM and Ephralm Mogale LM.




Figure 1: Locality Map

Route Alternatives

Two route alternatives were considered in the previous Scoping and EIA Report (2010). Alternative 1 was approved by DEA in the EA dated 28 July 2011. Eskorn has purchased the land for the substation (also authorised in 2011) and Eskom has secured a 55m servitude for the line. Therefore Eskom has registered the servitude as a result of the previous Authorisation, which has now expired. Therefore no alternative routes will be considered as part of this Scoping and EIA Process.

Site Alternatives

Three site alternatives were considered in the previous Scoping and EIA Report (2010). Alternative 2 was approved by DEA in the EA dated 28 July 2011. Eskom has purchased the land Eskom has purchased the land for the substation and Eskorn has secured a 55m servitude for the line. Therefore no alternative sites will be considered as part of this Scoping and EIA Process.

Scope of Work

The scope of work includes:

- Construction of the Emkhiweni Substation, with 2x500MVA 400/132kV transformers; and
- Construction of the Emkhiweni-Silimela 400kV line.

400kV Line

A power line typically consists of pylons, which are tower-like structures that support electrical cables above the ground. The distance between each pylon is dependent on the type of terrain the lines cross. The standard width of a servitude for a 400kV Transmission line is 55m (27.5m on either side of the powerline).

In order for maintenance staff to access the lines and undertake routine maintenance or repair faults, it may be necessary to construct access roads. To protect the surrounding landscape from soil erosion storm water infrastructure may be required.

There are several types of towers/pylons. The types of pylons chosen for the project depend on several factors, these include:

- Terrain:
- Expense; and
- Recommendations from the visual specialist.

Eskom tries not to bind themselves to one tower/pylon type during the environmental assessment in case another type, based on the factors mentioned above, would be more suitable. Below are several examples of 400kV powerline types, which might be used.

Associated Infrastructure for the 400kV Line

The Emkhiweni Substation and Emkhiweni-Silimela 400kV Line would link into the proposed Wolwekraal substation in the north and the proposed Emkhiweni substation in the south.

To link the substations to the power lines, loop-in lines are required. These loop-in lines do not form part of this power line application but are part of both of the substation applications. The location of the loop-in lines depend on which route alternative (for the power line) and locality alternative (for the substation) are the preferred alternatives. Determining a loop-in line route is therefore a lengthy process and for the Emkhiweni-Silimela 400kV Line connection to the proposed Wolwekraal and Emkhiweni substation, this could only be determined after specialist studies had been undertaken, i.e. after the Scoping phase.

Very few new access roads may be required during installation of some sections of the towers and powerline; however, Eskom have advised that these access roads do not exceed any thresholds in terms of the EIA Regulations of 2014, as amended (07 April 2017).

Emkhiweni Substation

The proposed Emkhiweni substation would support the existing Rockdale substation. The proposed Emkhiweni substation would have a 1km x 1km footprint which would include the following:

- Two 400kV loop-in lines;
- Loop-in lines to the Arnot Vulcan power line;
- Offices and control rooms:
- Transformers:
- Breakers:
- Other equipment necessary for connecting the 400kV lines to the substation and the 132kV lines out of the substation; and
- Loop-in lines.

Does the project form part of any of the Strategic Infrastructure Projects (SIPs) as	YES	
described in the National Development Plan, 2011?		
Development Fidili 2011	V	

If YES, please indicate which SIPs are applicable in **Appendix 2**. You are also required to provide confirmation of SIP applications from the relevant sector representative which must be attached in **Appendix 2**

Is the project subject to the Integrated Resource Plan 2010 – 2030 (IRP) bidding process?	NO
	- 4

Please indicate which sector the project falls under by crossing out the relevant block in the table below:

Table 1 Greenfield transformation to urban or industrial Green economy + "Green" and energy-saving form (including mining) ndustries Infrastructure – electricity (generation, Biodiversity or sensitive area related activities transmission & distribution) Mining value chain Oil and gas Potential of metal fabrication capital & transport equipment - arising from large public Biofuels investments **Boat building** Nuclear Manufacturing - automotive products and Basic services (local government) – electricity components, and medium and heavy and electrification commercial vehicles Manufacturing - plastics, pharmaceuticals and Basic services (local government) - area chemicals lighting Manufacturing - clothing textiles, footwear and Infrastructure - transport (ports, rail and road) leather Basic services (local government access Forestry, paper, pulp and furniture Basic services (local government) - public Business process servicing transport Advanced materials Infrastructure – water (bulk and reticulation) Basic services (local government) - sanitation Aerospace Basic services (local government) - waste Basic services (local government) - education management Basic services (local government) - health Basic services (local government) water Agricultural value chain + agro-processing

Table 2

Not Applicable.

imperatives)

Does the listed activity/ies applied for form part of a larger project which is not a NO listed activity itself e.g. a road that is a listed activity that is needed to access a drilling site where the drilling does not constitute a listed activity. If indicated yes above, please provide a brief description on how the activity/ies relate to the larger project that forms part there of:

tenure

Other

GENERAL INFORMATION 3.

(linked to food security and food pricing

Tourism + strengthening linkages between

Basic services (local government) - public open spaces and recreational facilities

Infrastructure - information and

cultural industries and tourism

communication technology

Applicant name:	
Registration number	
applicant is a compan	
Trading name (if any)	9
BBBEE status	

Eskom Holdings SOC Ltd.	
2002/015527/30	
Eskom Holdings SOC Ltd.	
State Owned Company	

Basic services (local government) - housing

Basic services (local government) security of

Responsible person name (If the applicant is a company):					
Applicant/ Responsible person ID number:	7806260493088				
Responsible position, e.g. Director, CEO, etc.		Programme Manager			
Physical address:	Megawatt Park, Maxwell D	rive, Sunning	hill, Johannesburg		
Postal address:	P O Box 1091, Johannesbi	Jrg			
Postal code:	2000	Cell:			
Telephone:	011 800 4057	Fax;	011 800 3917		
E-mail:	KawadzA@eskom.co.za				
Provincial Authority:	Limpono Department of Eco	onomic Dove	lopment, Environment and Tourism		
Contact person:	Ms Aluwani Khorommbi	OHORNIC DEVE	opment, challonnell and Tourism		
Postal address:	Private Bag X 9484, Poloky	Hana			
Postal code:	0700	Cell:			
Telephone:	015 293 8300		045 000 0040		
E-mail:		Fax:	015 293 8319		
L-IIIali.	KhorommbiA@ledet.gov.za				
Provincial Authority:	Mpumalanga Department of Environmental Affairs	of Agriculture	e, Rural Development, Land and		
Contact person:	Hon. V.R. Shongwe				
Postal address:	Private Bag X 11219, Nelspr	uit			
Postal code:	1200	Cell:			
Telephone;	013 766 6074	Fax.	013 766 8429		
E-mail:	mathebulazc@mpg.gov.za; /	AkooleeAA@			
Local municipality: Contact person: Postal address:	Refer to Appendix 3.				
Postal code:		Cell:			
Telephone:		Fax:			
E-mail:					
In instances where there authorities with their contact Landowner:	is more than one local authorit act details as Appendix 3 . Refer to Appendix 4.	y involved, p	lease attach a list of those local		
Contact person:					
Postal address:					
Postal code:	-	Cell:	*		
Telephone:		Fax:			
E-mail:		Гах			
integrated projects as con	ndix 4. Unless the application ntemplated in the Infrastructur	n is in respo	a list of those landowners with their ect of linear activities or strategic ent Act, 2014, written consent of		
iandowner/s must be subr	nitted in Appendix 4.				
Identified Competent Authority to consider the application:	Department of Environmental	·			
Reason(s) in terms of S24C of NEMA 1998 as amended:	The Minister of the Department Authority to decide on application Holdings SOC Ltd. is an organized to the Minister of the Department of the Minister of the Department of the Minister of the Department of the Minister of t	cations subn	onmental Affairs is the Competent nitted by organs of state. Eskom		

4. ENVIRONMENTAL ASSESSMENT PRACTITIONER (EAP) INFORMATION

EAP company name:	Nemai Consulting					
B-BBEE	Contribution level 1 (indicate 1 to 8 or non compliant)		Percentage Procurement recognition	135%		
Professional affiliation/registration:	Pr.Sci.Nat-Environmental Sc	ience, Re	gistration Numbe	r: 116238		
Contact person:	Kristy Robertson					
Company:	Nemai Consulting					
Physical address:	147 Bram Fischer Drive, FERNDALE, 2194					
Postal address:	P.O Box 1673, SUNNINGHII					
Postal code:	2157	Cell:		9 2850		
Telephone:	011 781 1730	Fax:	011 78	31 1731		
E-mail:	kristyr@nemai.co.za					

The appointed EAP must meet the requirements of Regulation 13 of GN R.982, dated December 2014. The declaration of independence of the EAP and undertaking under oath or affirmation that all the information submitted or to be submitted for the purposes of the application is true and correct must be submitted as **Appendix 9**.

5. SITE DESCRIPTION

Provide a detailed description of the site involved in the application.

Province	Mpumalanga Province	
District Municipality	Nkangala District	
Local Municipality	Steve Tshwete Local Municipality	
Ward number(s)	28, 14, 27, 17, 9, 29	
Nearest town(s)	Doornkop, Mhluzi, Middelburg	
Farm name(s) and number(s)	Refer to Appendix 5	
Portion number(s)		

Province	Limpopo Province	_
District Municipality	Greater Sekhukhune	82
Local Municipality	Elias Motsoaledi Local Municipality	
Ward number(s)	12, 13, 14	
Nearest town(s)	Cobalt, Groblersdal	- 2.5
Farm name(s) and number(s)	Refer to Appendix 5	
Portion number(s)		

Province	Limpopo Province	
District Municipality	Greater Sekhukhune	
Local Municipality	Ephraim Mogale Local Municipality	
Ward number(s)	5	
Nearest town(s)	Marble Hall	
Farm name(s) and number(s)	Refer to Appendix 5	
Portion number(s)		

Surveyor General 21 digit code

(If there are more than 4, please attach a list with the rest of the codes as **Appendix 5**. Where the 21 digit SGID and farm name are not available, the coordinates of the boundary of the property or properties must be provided in **Appendix 5**.

1	2	3		4		
Are the prope	ere any othe	r applications for	Environmental A	uthorisation o	n the same	NO
		-1-11-61				V
		cate the following				
	etent Authori				· · · · · · · · · · · · · · · · · · ·	
Refer	ence Number	г				
Projec	t Name					
Please	e provide det	ails of the steps ta	ken to ascertai	this informat	ion:	
				· and morning	1011.	
Not A	oplicable.					
INUL A)	phicapie.					

6. ACTIVITIES TO BE AUTHORISED

For an application for authorisation that involves more than one listed activity that, together, make up one development proposal, all the listed activities pertaining to this application must be indicated.

Listed and 98	ed description of listed activities associate activity as described in GN R 983, 984	Description of project activity that triggers listed activity
develo	N R.983 Item XX(x): The opment of bridge exceeding 100 ametres in size within a watercourse	e.g. A bridge measuring 110 square metres will be constructed within the watercourse
	o. 12 (ii):	A few of the proposed tower structures will fall within watercourses and will have an overall footprint above 100 square metres, the exact footprint is to be
	velopment of-	determined in the EIA Phase.
(ii) infra	astructure or structures with a physical	
footprin	nt of 100 square metres or more;	
	such development occurs— in a watercourse. no—	
(aa)		
(bb)	where such development activities are related to the development of a port or harbour, in which case activity 26 in Listing Notice 2 of 2014 applies;	
(cc)		
(dd)	where such development occurs within an urban area;	
(ee)		
ff)	the development of temporary	
	cture or structures where such	
frastru	cture or structures will be removed	

within 6 weeks of the commencement of	
development and where indigenous	
vegetation will not be cleared.	um 1.9 d. d
GN No. 983 (04 December 2014 of NEMA)	"Dangerous goods" that are likely to be associated
Item No. 14:	with the greater project, are fuel stores during the
	construction phase or hazardous chemical substances
The development and related operation of	at the substation during the operational phase.
facilities or infrastructure, for the storage, or	Threshold of 80 m ³ expected to be exceeded.
for the storage and handling, of a dangerous	
good, where such storage occurs in	
containers with a combined capacity of 80	
cubic metres or more but not exceeding 500	
cubic metres.	The second secon
GN No. 983 (04 December 2014 of NEMA)	A few of the proposed tower structures will fall within
Item No. 19:	watercourses and will involve the removal of soil
The infilling or depositing of any material of	within a watercourse of more than 10 cubic metres.
more than 10 cubic metres into, or the	
dredging, excavation, removal or moving of	
soil, sand, shells, shell grit, pebbles or rock of	
more than 10 cubic metres from a	
watercourse.	
GN No. 983 (04 December 2014 of NEMA)	Clearance of large areas associated with the
Item No. 27 (ii):	construction footprint of the substation.
Remino. Zi tur.	Constitution to the constitution and the constituti
The clearance of an area of 1 hectares or	
more, but less than 20 hectares of indigenous	
vegetation, except where such clearance of	
indigenous vegetation is required for-	
•	
(ii) maintenance purposes undertaken in accordance with a maintenance	
management plan. GN No. 983 (04 December 2014 of NEMA)	Footprint of project on agricultural land and game
Item No. 28:	farms, outside of an urban area.
ILEM INO. 26.	iditio, outside of all albait alou
Residential, mixed, retail, commercial,	
industrial or institutional developments where	1
such land was used for agriculture, game	
farming, equestrian purposes or afforestation	
on or after 01 April 1998 and where such	
development:	
(i) will occur inside an urban area, where the	
total land to be developed is bigger than 5	
hectares; or	
(ii) will occur outside an urban area, where	
the total land to be developed is bigger than 1	
hectare;	
excluding where such land has already been	
developed for residential, mixed, retail,	
commercial, industrial or institutional	
purposes.	The state of a second s
GN No. 984 (04 December 2014 of NEMA)	The project involves the proposed construction of a
Item No. 9:	400kV powerline (outside the urban edge).
The development of facilities or infrastructure	
for the transmission and distribution of	
electricity with a capacity of 275 kilovolts or	
more, outside an urban area or industrial	

complex excluding the development of bypass infrastructure for the transmission and distribution of electricity where such bypass infrastructure is —

- (a) temporarily required to allow for maintenance of existing infrastructure;
- (b) 2 kilometres or shorter in length;
- (c) within an existing transmission line servitude: and
- (d) will be removed within 18 months of the commencement of development.

GN No. 985 (04 December 2014 of NEMA) Item No. 12 (a(ii)):

The clearance of an area of 300 square metres or more of indigenous vegetation except where such clearance of indigenous vegetation is required for maintenance purposes undertaken in accordance with a maintenance management plan.

e) Limpopo

- i. Within any critically endangered or endangered ecosystem listed in terms of section 52 of the NEMBA or prior to the publication of such a list, within an area that has been identified as critically endangered in the National Spatial Biodiversity Assessment 2004;
- ii. Within critical biodiversity areas identified in bioregional plans; or
- iii. On land, where, at the time of the coming into effect of this Notice or thereafter such land was zoned open space, conservation or had an equivalent zoning.

f) Mpumalanga

- i. Within any critically endangered or endangered ecosystem listed in terms of section 52 of the NEMBA or prior to the publication of such a list, within an area that has been identified as critically endangered in the National Spatial Biodiversity Assessment 2004:
- ii. Within critical biodiversity areas identified in bloregional plans; or
- iii. On land, where, at the time of the coming into effect of this Notice or thereafter such land was zoned open space, conservation or had an equivalent zoning or proclamation in terms of NEMPAA.

GN No. 985 (04 December 2014 of NEMA) Item No. 14:

The development of-

- (ii) infrastructure or structures with a physical footprint of 10 square metres or more; where such development occurs—
- (a) within a watercourse;

of more than 300 square metres within sensitive areas such as threatened ecosystems, CBAs and conservation areas.

The proposed development will require the clearance

The proposed development will involve tower structures within watercourses which fall within or near sensitive areas such as protected areas and CBAs.

e) Limpopo

i. Outside urban areas:

(aa) A protected area identified in terms of NEMPAA, excluding conservancies;

(ff) Critical biodiversity areas or ecosystem service areas as identified in systematic biodiversity plans adopted by the competent authority or in bioregional plans;

(hh) Areas within 10 kilometres from national parks or world heritage sites or 5 kilometres from any other protected area identified in terms of NEMPAA or from the core area of a biosphere reserve.

f) Mpumalanga

i. Outside urban areas:

(aa) A protected area identified in terms of NEMPAA, excluding conservancies;

(ff) Critical biodiversity areas or ecosystem service areas as identified in systematic biodiversity plans adopted by the competent authority or in bioregional plans;

(hh) Areas within 10 kilometres from national parks or world heritage sites or 5 kilometres from any other protected area identified in terms of NEMPAA or from the core area of a biosphere reserve.

Please note that any authorisation that may result from this application will only cover activities specifically applied for. Co-ordinate points indicating the location of each listed activity must be provided with the relevant report (i.e. either BAR or EIR).

Please provide a project map indicating any sensitive areas (e.g. critical biodiversity area, World Heritage Site, etc.) overlaid by the study area in **Appendix 6**.

A project schedule, indicating the different phases and timelines of the project, must be attached as **Appendix 7**.

7. PUBLIC PARTICIPATION

Provide details of the public participation process proposed for the application as required by Regulation 41(2) of GN R .982, dated December 2014.

An overview of the Public Participation is outlined below that will allow the public to engage throughout the application process and project implementation phases:

First Public Notification - Project Announcement and Public Review of the Draft Scoping Report

The directly affected and adjacent landowners will be notified and encouraged to register as Interested and Affected (IAPs). First notification of the public regarding the proposed project will take place through the following methods:

 Background Information Documents (BIDs) and Reply Forms will be emailed and hand delivered to all directly adjacent landowners/occupiers and possible IAPs identified that may have an interest in the project. The BID will include a Comments Form to allow IAPs to register and raise queries or concerns regarding the project;

 Onsite notices, which also serve as notification of the project, will be placed in strategic locations on and around the proposed site; and

 Regional and Local newspaper advertisements will be placed in the following papers listed below:

	Regional or Local	Name	Language
1	Regional	The Star	English
2	Regional	The Citizen	English
3	Regional	Die Beeld	Afrikaans
	Regional	The Sowetan	English
j	Local	Middelburg Observer	English
3	Local	Daller	English
7	Local	Polokwane Observer	English

A database of IAPs, which includes Authorities, different spheres of government (national, provincial and local), the Local Ward Councillors, stakeholders, landowners, interest groups and members of the general public, will be prepared by Nemai Consulting.

IAPs will be granted an opportunity to review and comment on the Draft Scoping Report (DSR). A hard copy of the report will be made available. Copies of the DSR will be provided to the Municipality, as well as Provincial and National Governmental Departments. Notices will contain the following information:

- DSR review period IAPs and Commenting Authorities will be given 30 days to submit comments on the report;
- Venues/electronic links where hard copies of the DSR can be reviewed; and
- Details of the review process for the DSR.

Second Notification - Public Review of the Draft EIA Report

Registered IAPs will be granted an opportunity to review and comment on the Draft EIA Report. The same process as above for the Scoping Phase applied for the Draft EIA Report.

Final Public Notification

Nemai Consulting will notify all the registered IAPs of the Departments decision and the Appeal period. These notifications will include the appeal procedure to the decision and key reasons for the decision. A copy of the decision will also be provided to the registered IAPs on request. Notification letters will be prepared and sent to the registered IAPs contained in the database. These letters will contain the following information:

- The outcome of the application and reasons for decision;
- Details on where the decision can be accessed; and
- An explanation of the appeal procedure and timeframes.

Newspaper advertisements will also be placed in the same newspapers as the original notification highlighting the same information as above.

8. OTHER AUTHORISATIONS REQUIRED

LEGISLATION	AUTHORISATION REQUIRED	APPLICATION SUBMITTED
SEMAs		OCDMITTED
National Environmental Management: Air Quality Act	NO 🗸	
National Environmental Management: Biodiversity Act	NO	
National Environmental Management: Integrated Coastal Management Act	NO	
National Environmental Management: Protected Areas Act	NO	
National Environmental Management: Waste Act	NO	
National legislation		
Mineral Petroleum Development Resources Act	NO	
National Water Act	NO	

	√
National Heritage Resources Act	NO V
Others: Please specify	NO V

If authorisation is necessary in terms of the National Environmental Management: Waste Act, please contact the Department for guidance on the Integrated Permitting System.

Note that in terms of sections 7B and 7C of the National Environmental Management: Integrated Coastal Management Act, 2008 (Act No. 24 of 2008) ICMA, a pre-approval for a reclamation application in terms of the ICMA should first be issued by the Minister prior to the submission of a NEMA Chapter 5 EA application to the NEMA competent authority (CA).

9. LIST OF APPENDICES

y, Lioi	OF AFFERDIOEO	SUBMITTED
Appendix 1	Proof of Payment/Motivation for Exclusion	YES 🗸
Appendix 2	Strategic Infrastructure Projects	YES
Appendix 3	List of Local Municipalities (with contact details)	YES
Appendix 4	List of land owners (with contact details) and written consent of land owners.	YES ✓
Appendix 5	List of SGIDs	YES
Appendix 6	Project map	YES
Appendix 7	Project schedule	YES
Appendix 8	Declaration of Applicant	YES
Appendix 9	Declaration of EAP and undertaking under oath or affirmation	YES

APPENDIX 1 PROOF OF PAYMENT/ MOTIVATION FOR EXCLUSION





147 Bram Fischer Drive FERNDALE 2194

P O Box 1673 SUNNINGHILL 2157 Tel: 011 781 1730 Fax: 011 781 1731 www.nemai.co.za

Reference: 10643-2018406-Motivation for Exclusion

06 April 2018

Department of Environmental Affairs Environment House 473 Steve Biko PRETORIA 0083

ATTENTION: Director: Integrated Environmental Authorisations

RE:

MOTIVATION FOR EXCLUSION OF PAYMENT FEE FOR APPLICATION FOR ENVIRONMENTAL AUTHORISATION FOR THE PROPOSED EMKHIWENI SUBSTATION AND 400KV LINE FROM EMKHIWENI SUBSTATION TO SILIMELA

Dear Sir/Madam

The Applicant for this project is Eskom Holdings (SOC) Ltd, a State Owned Company, and is thus exempt from paying the application fee applicable for the attached Environmental Authorisation Application.

If you require further information, please do not hesitate to contact the undersigned.

Yours Sincerely, Nemai Consulting

Kristy Robertson

Environmental Assessment Practitioner



APPENDIX 2 STRATEGIC INFRASTRUCTURE PROJECTS

SIP 1: Unlocking the northern mineral belt with Waterberg as the catalyst

- Unlock mineral resources
- Rail, water pipelines, energy generation and transmission infrastructure
- Thousands of direct jobs across the areas unlocked
- Urban development in Waterberg first major post-apartheid new urban centre will be a "green" development project
- Rail capacity to Mpumalanga and Richards Bay
- Shift from road to rail in Mpumalanga
- Logistics corridor to connect Mpumalanga and Gauteng.

SIP 2: Durban-Free State-Gauteng logistics and industrial corridor

- Strengthen the logistics and transport corridor between SA's main industrial hubs
- Improve access to Durban's export and import facilities
- Integrate Free State Industrial Strategy activities into the corridor
- New port in Durban
- Aerotropolis around OR Tambo International Airport.

SIP 3: South-Eastern node & corridor development

- New dam at Mzimvubu with irrigation systems
- N2-Wild Coast Highway which improves access into KwaZulu-Natal and national supply chains
- Strengthen economic development in Port Elizabeth through a manganese rail capacity from Northern Cape
- A manganese sinter (Northern Cape) and smelter (Eastern Cape)
- Possible Mthombo refinery (Coega) and transshipment hub at Ngqura and port and rail
 upgrades to improve industrial capacity and performance of the automotive sector.

SIP 4: Unlocking the economic opportunities in North West Province

- Acceleration of investments in road, rail, bulk water, water treatment and transmission infrastructure
- Enabling reliable supply and basic service delivery
- Facilitate development of mining, agricultural activities and tourism opportunities
- Open up beneficiation opportunities in North West Province.

SIP 5: Saldanha-Northern Cape development corridor

- Integrated rail and port expansion
- Back-of-port industrial capacity (including an IDZ)
- Strengthening maritime support capacity for oil and gas along African West Coast
- Expansion of iron ore mining production and beneficiation.

SIP 6: Integrated municipal infrastructure project

Develop national capacity to assist the 23 least resourced districts (19 million people) to address all the maintenance backlogs and upgrades required in water, electricity and sanitation bulk infrastructure. The road maintenance programme will enhance service delivery capacity thereby impacting positively on the population.

SIP 7: Integrated urban space and public transport programme

Coordinate planning and implementation of public transport, human settlement, economic and social infrastructure and location decisions into sustainable urban settlements connected by densified transport corridors. This will focus on the 12 largest urban centres of the country, including all the metros in South Africa. Significant work is underway on urban transport integration.

SIP 8: Green energy in support of the South African economy

Support sustainable green energy initiatives on a national scale through a diverse range of clean energy options as envisaged in the Integrated Resource Plan (IRP2010) and support bio-fuel production facilities.

indicate capacity in MW:

SIP 9: Electricity generation to support socioeconomic development

Accelerate the construction of new electricity generation capacity in accordance with the IRP2010 to meet the needs of the economy and address historical imbalances. Monitor implementation of major projects such as new power stations: Medupi, Kusile and Ingula.

indicate capacity in MW:

SIP 10: Electricity transmission and distribution for all

Expand the transmission and distribution network to address historical imbalances, provide access to electricity for all and support economic development.

Align the 10-year transmission plan, the services backlog, the national broadband roll-out and the freight rail line development to leverage off regulatory approvals, supply chain and project development capacity.

SIP 11: Agri-logistics and rural infrastructure

Improve investment in agricultural and rural infrastructure that supports expansion of production and employment, small-scale farming and rural development, including facilities for storage (silos, fresh-produce facilities, packing houses); transport links to main networks (rural roads, branch train-line, ports), fencing of farms, irrigation schemes to poor areas, improved R&D on rural issues (including expansion of agricultural colleges), processing facilities (abattoirs, dairy infrastructure), aquaculture incubation schemes and rural tourism infrastructure.

SIP 12: Revitalisation of public hospitals and other health facilities

Build and refurbish hospitals, other public health facilities and revamp 122 nursing colleges. Extensive capital expenditure to prepare the public healthcare system to meet the requirements of the National Health Insurance (NHI) system. The SIP contains major builds for 6 hospitals.

SIP 13: National school build programme

A national school build programme driven by uniformity in planning, procurement, contract management and provision of basic services. Replace inappropriate school structures and address basic service backlog and provision of basic services under the Accelerated School Infrastructure Delivery Initiative (ASIDI). In addition, address national backlogs in classrooms, libraries, computer labs and admin buildings. Improving the learning environment will strengthen outcomes especially in rural schools, as well as reduce overcrowding.

SIP 14: Higher education infrastructure

Infrastructure development for higher education, focusing on lecture rooms, student accommodation, libraries and laboratories, as well as ICT connectivity. Development of university towns with a combination of facilities from residence, retail to recreation and transport. Potential to ensure shared infrastructure such as libraries by universities, FETs and other educational institutions. Two new universities will be built - in Northern Cape and Mpumalanga.

SIP 15: Expanding access to communication technology

Provide for broadband coverage to all households by 2020 by establishing core Points of Presence (POPs) in district municipalities, extend new Infraco fibre networks across provinces linking districts, establish POPs and fibre connectivity at local level, and further penetrate the network into deep rural areas.

While the private sector will invest in ICT infrastructure for urban and corporate networks, government will co-invest for township and rural access, as well as for e-government, school and health connectivity.

The school roll-out focus is initially on the 125 Dinaledi (science and maths-focussed) schools and 1525 district schools. Part of digital access to all South Africans includes TV migration nationally from analogue to digital broadcasting.

SIP 16: SKA & Meerkat

SKA is a global mega-science project, building an advanced radio-telescope facility linked to research infrastructure and high-speed ICT capacity and provides an opportunity for Africa and South Africa to contribute towards global advanced science projects.

SIP 17: Regional integration for African cooperation and development

Participate in mutually beneficial infrastructure projects to unlock long-term socio-economic benefits by partnering with fast growing African economies with projected growth ranging between 3% and 10%.

The projects involving transport, water and energy also provide competitively-priced, diversified, short and medium to long-term options for the South African economy where, for example, electricity transmission in Mozambique (Cesul) could assist in providing cheap, clean power in the short-term whilst Grand Inga in the DRC is long-term.

All these projects complement the Free Trade Area (FTA) discussions to create a market of 600 million people in South, Central and East Africa.

SIP 18: Water and sanitation infrastructure


A 10-year plan to address the estimated backlog of adequate water to supply 1.4m households and 2.1m households to basic sanitation.

The project will involve provision of sustainable supply of water to meet social needs and support economic growth. Projects will provide for new infrastructure, rehabilitation and upgrading of existing infrastructure, as well as improve management of water infrastructure.

APPENDIX 3 LIST OF LOCAL MUNICIPALITIES

Local municipality:	Steve Tshwete Local Municipality B Khenisa				
Contact person:					
Postal address:	P.O Box 14, Middelburg	P.O Box 14, Middelburg			
Postal code:	1050	Cell:	Te C		
Telephone:	013 249 7000	Fax:			
E-mail:	mmoffice@stm.gov.za				
		•			
Local municipality:	Elias Motsoaledi Local Municipality				
Contact person:	T Mthombeni				
Postal address:	P.O Box 48, Groblersdal				
Postal code:	0470	Cell:			
Telephone:	013 262 3056	Fax:	•		
E-mail:	tmthombeni@emlim.gov.za				
Local municipality:	Ephraim Mogale Local Municipality				
Contact person: Mr C Badenhorst					
Postal address:	PO Box 111, Marble H	a			
Postal code:	0450	Cell:	-		
Telephone:	013 261 8480	Fax:	•		
E-mail: cbadenhorst@emogalelm.gov.za					

APPENDIX 4 LIST OF LAND OWNERS WRITTEN CONSENT OF LAND OWNERS



SUBSTATION LANDOWNER DATABASE

	Consuma
	Email Address
	Physical Address
	Postal Address
ALABAGE	Mobile Number 0716072673 0716072673
	HomeWork Number 0113782530 0113782530
	Surante Korff Korff
	Name Danck Danck
The second second	Organisabor/Trust Organisabor/Trust INGWE SUPFACE HOLDAGS LTD INGWE SUPFACE HOLDAGS LTD EAVERTOR COULDINGS LTD &
	Property Description Perpon 14 of Farm Reptonsen 314 JB Porbot 4 of Farm Reptonsen 314 JS
	21 Chet Code MS000000000031400014
t	2 = 2 5 T



LOOP in LINES LANDOWNER DATABASE

			Comments Comments						
		Physical Address						2010 ACCOUNT OF MINISTER AND	
W.		Postal Address					CO BOY SEPRENT THE CO.	2010	
VER DATABAS		Homework Number Mobile Number	Of Contracts	200,000	13	Ī	0024000000		
OUT IN LINES LANDOWNER DATABASE	Ī	Nomervice Promervice	Korff 04137824		O13762673	Korff	MURRA DI 4427439		
LOOP IN	Nerra	1	Dencia	THE PERSON NAMED IN	2000	Derrick	JAMES HOUSTON		
	Organisation/Trust	WICHE GIBCACE LOS PASSOS		ACTION EMENTS COME SOUTH	STATE OF THE STATE	TAY OF THE PURPOSE LTD &	TAVISION COLLERES PTY LTD		
	Property Description	Portion 14 of Farm Restorisin 314 IS	Boundary S.A	THE WORLD SHOOT OF PARTIE CONSIDERATION STATE AND ADDRESS AND ADDR	Portion 2 of Ferm Backgarans 314.86				
A STATE OF THE STA	8000 1000 12	10.1500000000001400014	2 TDJS00000000150004		T0.45000000000031400002	69			



u
U
S S
4
DATARACE
c
2
Ц
5
ANDOMNER
ŏ
2
I HODE!
ö
7
E
Ŕ
W
S
E
55m

	Andrew A										
	The section of the se	Property Description	OrganisationThan	į	Surmen	Homeleton Is an					
	Thusbackers 400007	T	HIGHE BLEFACE HOLDHOS LTD	Darck	200		MODE Number	Possel Address	Physical Address	Deed Address	
Control of the cont			TAMSTOCK COLLIENES PTY LTD	Detch JAMES HOUSTON	Kom MURPAY	011776230	0716073873 0824890967	PO BOX BENEVAT REVAILABLE 2010	to the state of th		
	Philosocococers.Agos.77	Perdon 17 of Ferm Reference 334 IS	Prints	TACKS COMMAN	-		10 10		JOHNSON THE PARTICION HOPTH		
Control of the cont	1362000000000000000000000000000000000000	Cheffer 31 of Spot Mediosop 314 &			Share.	#12964com/	ORASSORTING SPLTSCAM	WELLOOP, CENTRA		Stationard orning	
Part Anticontrol Part Anticontrol Part	60 Indet Africanopoundation	Pertine 29 of Farm Shrufagerult 834.35	PAGE SON LANGTHES					-			
Control Michael State Sta	ACCOUNT SANCTON OF THE PARTY OF	Perdon 24 of Pero Hadisague 534 JS	8		My Gerri			N 25 10 10 10 10 10 10 10 10 10 10 10 10 10			
	**************************************	Monthson To de Manhabar I Torres and Tourisment	-			2	371 2813			Total Control of the last	(State of Sec.
Control of the colores Control of the colo	TO SECRETARIO SECURIO	Parties 2 of fem 1984 200 to	0.00			The state of the s	0035748530			-	
The part of the state of the	Furtampoddoorgaegery	Perform 7 of Parts URIGA 200 AS	THE SHEETS FOR ITS	Densit	No.	21,276,550	0,167,973				
Control of the single-base of	Lappose/Znoccostosaga,	RE of Parties 3 of Parm Hedboots 25p. p.	STEM TSPWETE LOCAL NEWSONALITY				The second second	The second second			
	Personancia de la companya del companya de la companya del companya de la company	Perfor 4 of Form Hosburger 200 IS	STRVP TOWNSTELLOCAL MARKETINGS				082304863m				
Figure 10 to the control of the co	THEODOCODOCODOCOCCI.	ME of Purties 22 of farm Mathematic 236 JS	de la constantina			000	OCCUPANCIES.			Contract of the last	
The third below wilder the second of the s	10,000,000,000,000,000,000,000,000,000,	Purties 9 of form Redborton 206.6	STANT TRANSPORTE LOCAL MARINE TALABLE							1300 000	
Act Company	Telegopopopopopological Telegopopological Telegopopological Telegopopopopological Telegopopopological Telegopopopological Telegopopopopological Telegopopopopological Telegopopopopopological Telegopopopopopological Telegopopopopopological Telegopopopopopopological Telegopopopopopopopological Telegopopopopopopopopopopopopopopopopopopop	Per Son E of Form Raphyman 200 M.	Comba		Matthe		003046030				
The state of the minimises states The states <td>PORIODOGGGGGGGGGGGGGGGGGGGGGGGGGGGGGGGGGG</td> <td>No of form Budgata 366.00</td> <td>-</td> <td>Mark</td> <td>-</td> <td></td> <td>Mar (S) 175</td> <td></td> <td></td> <td>The state of the s</td> <td>25 00000</td>	PORIODOGGGGGGGGGGGGGGGGGGGGGGGGGGGGGGGGGG	No of form Budgata 366.00	-	Mark	-		Mar (S) 175			The state of the s	25 00000
Part Delication Part P	The Succession Supplies	Purting of Plans Bardings, Stern		MAXD/EDLA (Q.MS	SHUDANIA	(442-cq 1447)		7			
Figure 15 of blackery time of the control products o	PRODEGOGGGGGGGGGGGGGGGGGGGGGGGGGGGGGGGGGG	Pertina 363 of Middlebory Town and Townshood, 347	- Clarity Common					T	AND PROPERTY OF THE PARTY OF TH		346
Part 150 Anticke 150		R									
Partic P	Territo00000000018792852	-					200				Section
Total of the state of	National Control of the Control of t										
The content of the	TOTAL DESCRIPTION OF THE PARTY		No bride								
		923	NOTS GALDINE CC.	VIOLE	amo	#1375@edgs	Child same 1				
Particus 2 of the state of the sta	000000000000000000000000000000000000000	M of form Tondays 330 m	The Continue	10				1000	R SECTION SOLD		Manual Section 1
Public 2 of the statement p 25 2 Public 2 of th	NO SERVICIO DE LA COMPANSIONA DEL COMPANSIONA DE LA COMPANSIONA DE LA COMPANSIONA DE LA COMPANSIONA DEL COMPANSIONA DE LA COMPANSIONA DE L	Charlem 2 of frem Budgerby 200 of	Photo	No. of Concession, Name of Street, or other Persons and Street, or other P	continue	NT / 17 / 10 / 17	MED THE STORM				
Weeken by a flow of the flower by a flower	67 May 10 To		Private	VCT08 CHEEK	Open.		9625 PR44				
Partic of the Line and Control of the Contr	01200000000000000000000000000000000000		Private			and and		MENTAL SORE	MERCAL ALDO	COMP.	
	SEGRECOS DE COMPOSITION DE COMPOSITI	200 M		Action Acobs	Tanana a		9672 559 230				
Virtual of from Learnership 2015 SPEED CLOSET TRUST Virtual and Freedom 2015 Virtual and Freed	SECTION AND PARTY OF TAXABLE			Patient	Acres Abrabas Manage		MC79673				
Perton as of from december 2017 Perton 2	0.9000000000000000000000000000000000000	1	Selectional Of the headth of least-letter	App.	de find	of treatment				Personal Commence	
	OUSTONOMINE CONTRACTOR OF THE PROPERTY OF THE	1	reservable most	WILLIEM MENDRIK	Chem		1711/906220			THE ARTS AND AREAS.	
Figure 5 of from Secretary 51 of the Secreta			PIETER CLOSTS TRUST	WILLIAM HENDRIK	Champ						
The light of the development bill of the control	######################################						077906401				
Tente of form conduction places Tente of form	CONTROL OF THE PROPERTY.		The depotation of Sands Address	Chamber of the last	Topogo and		PASSAGR5				
Red Former Controlled by SASE The Control	-		P01400	Handy Johnson Jesters	Remain	STATISTICS.					
	000000000000000000000000000000000000000		TO SOURCE CHESTS AND				95,295,000 90,212,8719	_	12 GOEDHOOP	MARKS AND	
Value of the first fir	CONTRACTOR SANDOR		Disself C. Principio Pr. 144	1		1000			POWER COST OF 1975		
The bill of the filter below 1	Laboration Colors and	A OF YORTH MANAGED 242 IS	HOPFIE HOPFMANN TRUST		THE STATE OF THE S		EL 1885 DOS				
Pertina of Note and All States of Note and Al	Military of the Company of the Compa	Petition and force disember 241.45	Warthfor, Bendstratecht, beandern oc							SCREENING SALES	
Market of from Nutroents (25) From Nutroent	1,50000 M200000000000000000000000000000000	Perfect of from Hamble 1911.	Perhite the headschool from the x LC	100	Sychology		SCHRITTON .				
Windless (Each Profittions SEE) (Information Control Co			Ī	3	Opportuggen		6572561789			Probablishes	
If of their Publishes 13.55	ISOSOCIO LA CONTRACTOR DE LA CONTRACTOR				Company		1700			1 To 10 No. 10 N	Mr Controlled and the
Fig Time Publishing Fig Time Figure Figu	diversion of the last			- Long	nga.		DALIBER				effected porton to life.
	THE PROPERTY AND ADDRESS OF THE PARTY AND ADDR	M. of Farm Pullments 210 IS	Whether	The same							See to be presented at 1 die
	M90000000111000001	M. of Sucre Algebra 124 (6)	Camar CC			1	10,094,0479	8 100			To low
And the first manufacture of the	Includence of the Contract				C. Carriero		22,669,1004				
FALCON POREST TRADING 39 PTV.LTD LEGN SALES STATEMENT OF SALES STATEMENT OF SALES SA	Library Spinson		Ť		ľ	Ī					
POSBUS DOS, REÁLISPOCRET, WITBLANC, ARRICOSTISTATISTATIS, ICANSPOCRET MPURALANDA, 001080 HOLIDAY TOWN JAPON N. P.		105	Ť	I	1	Ĭ		_	-	SENDENCE SERVICES AND CO. AND	
									-		

to the state of th	
	200
LCL OWNUS RIVER, WES	2
IX 541, CHARUS RIVER 720	OBOX 541, CHARUS RIVER 7201 OHBIUS, WESTERN CAPE, SOUTH AFRICA
PO DOLLER SON, DATE PO DOK 476, GROBLERSOAL, DECOLUTE SON, DETE	
X 549 MEREFORD	X 548 MEREFORD. FARM NO JSS1 RODIBOSIQUOF PLAAS.
to too, orceterable	POSTOS IUM, UN UNESTROUM, UNIV.
	CED 441 COCCO HOSE 128
STREET PROPERTY THE SERVICE SE	
ALTTER AV GRORLERSON.	TER AV GRORLERSDAL 40 TAUTES AV GRORLERSDAL ONTO
LANNESBURG, 2000	SSBURG, 2000 JOHANNISSBURG, 2000 113 SBURG STREET, TSHAWELO EXT 1 SOMETO, 01818
& RIDGEWAY, JOHNNESS	THE RECEIVAN JOHNSHESBURG. ROOM & REDGEN
Postal Address	al Address

APPENDIX 5 LIST OF SGIDS / COORDINATES OF THE BOUNDARY OF THE PROPERTY OR PROPERTIES (WHERE SGID AND FARM NAME ARE NOT AVAILABLE)



SUBSTATION LANDOWNER DATABASE

No.	21 Didit Code	Property Description
1	T0JS00000000031400014	Portion 14 of Farm Rietfontein 314 JS
2	T0JS00000000031400004	Portion 4 of Farm Rietfontein 314 JS



LOOP in LINES LANDOWNER DATABASE

No.	21 Didit Code	Property Description
1	T0JS00000000031400014	Portion 14 of Farm Rietfontein 314 JS
2	T0JS00000000031500034	Portion 34 of Farm Goedehoop 315 JS
3	T0JS00000000031400002	Portion 2 of Farm Rietfontein 314 JS




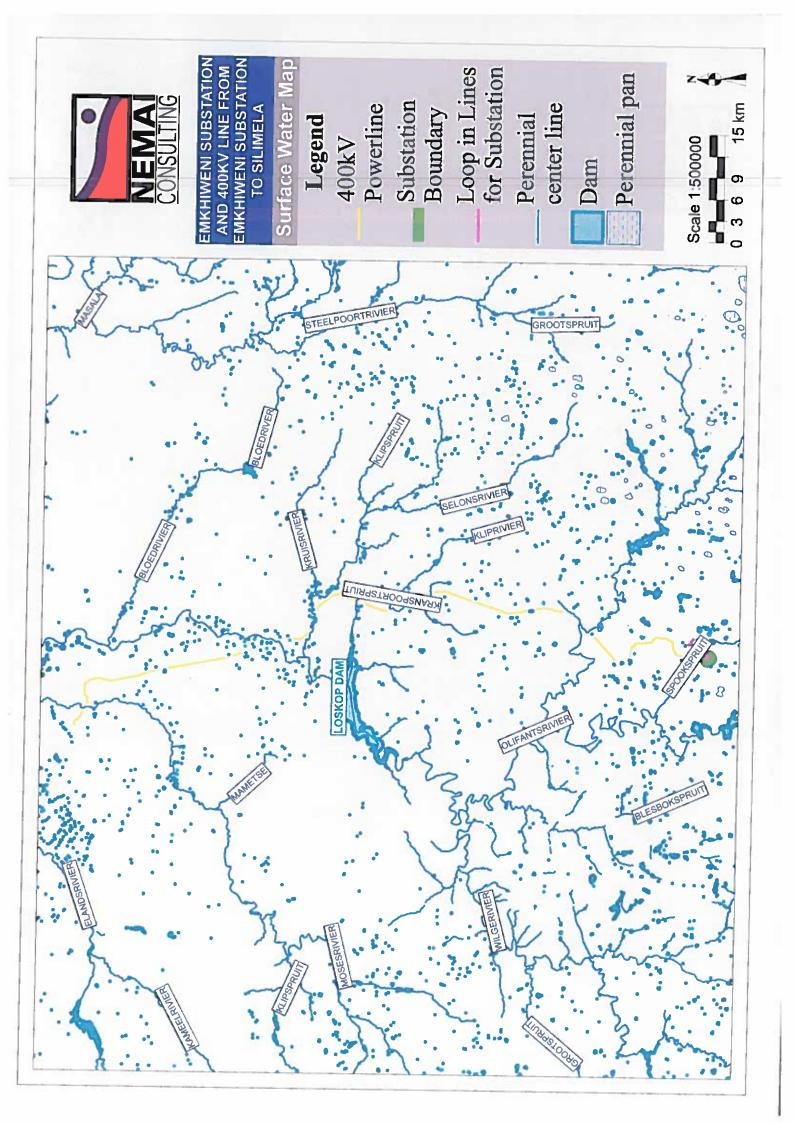
55m SERVITUDE LANDOWNER DATABASE

No.	21 Digit Code	Property Description
1	T0JS00000000031400014	Portion 14 of Farm Rietfontein 314 JS
2	T0JS00000000031400002	Portion 2 of Farm Rietfontein 314 JS
3	T0J500000000031400017	Portion 17 of Farm Rietfontein 314 JS
5	TOJS00000000031400031	Portion 31 of Farm Rietfontein 314 IS
100	T0J500000000029100019	Portion 19 of Farm Elandspruit 314 JS
6	T0J500000000031400034	Portion 34 of Farm Rietfontein 314 JS
7	T0JS00000000028700027	RE of Portion 27 of Middleburg Town and Townlands 287 JS
8	T0JS00000000029000002	Portion 2 of Farm Uitkyk 290 JS
9	T0J50000000029000007	Portion 7 of Farm Uitkyk 290 JS
10	T0J500000000028600001	RE of Portion 1 of Farm Rietfontein 286 JS
11	T0JS00000000028600004	Portion 4 of Farm Rietfontein 286 JS
12	T0JS00000000028600012	RE of Portion 12 of Farm Rietfontein 286 JS
13	T0JS00000000028600009	Portion 9 of Farm Rietfontein 286 JS
14	T0JS00000000028600008	Portion 8 of Farm Rietfontein 286 JS
15	TOJS00000000028600000	RE of Farm Rietfontein 286 JS
16	T0J500000000028600002	Portion 2 of Farm Rietfontein 286 JS
17	T0JS00000000028700363	Portion 363 of Middleburg Town and Townlands 287 J
18	T0JS00000000028700352	Portion 352 of Middleburg Town and Townlands 287 J
19	T0JS00000000032000001	Portion 1 of Farm Toevlugt 320 JS
20	TOJS00000000037400044	Portion 44 of Farm Keerom 374 JS
21	TOJS00000000032000000	RE of Farm Toevlugt 320 JS
22	T0JS00000000026800007	Portion 7 of Farm Koelenhof 268 IS
23	T0JS00000000026700019	Portion 19 of Farm Leeuwpoortje 267 JS
4	T0JS00000000026700010	Portion 10 of Farm Leeuwpoortje 267 JS
25	T0JS00000000026700029	Portion 29 of Farm Leeuwpoort e 267 JS
6	T0JS00000000026700004	Portion 4 of Farm Leeuwpoortje 267 JS
7	T0JS00000000026700005	Portion 5 of Farm Leeuwpoortje 267 JS
8	T0JS000000000026700030	Portion 30 of Farm Leeuwpoortje 267 JS
	T0JS00000000024400009	Portion 9 of Farm Goedehoop 244 JS
0	T0J500000000024400010	Portion 10 of Farm Goedehoop 244 JS
2	T0JS00000000024400012	Portion 12 of Farm Goedehoop 244 JS
	T0J500000000024400000	RE of Farm Goedehoop 244 JS
3 4	T0JS00000000024400008	Portion 8 of Farm Goedehoop 244 JS
	T0JS00000000024200000	RE of Farm Mooiplaats 242 JS
5	T0JS00000000034100010	Portion 10 of Farm Kliprivier 341 JS
6	T0JS00000000034100003	Portion 3 of Farm Kliprivier 341 JS
7	T0JS00000000034100002 T0JS00000000011800002	Portion 2 of Farm Kliprivier 341 JS
9		Portion 2 of Farm Polfontein 118 JS
	T0JS0000000011800000	RE of Farm Polfontein 118 JS
1	T0JS00000000011400000	RE of Farm Alpha 114 JS
2	T0JS00000000011500001	Portion 1 of Farm Zeekoegat 115 JS
990	T0JS00000000011500003	Portion 3 of Farm Zeekoegat 115 JS
3	T0JS00000000011500006	Portion 6 of Farm Zeekoegat 115 IS

Lough Hand to a state of the st	T01S00000000001208	06
Portion 1208 of Farm Loskop Noord 12 JS	10150000000001201205	68
Portion 689 of Farm Loskop Moord 12 15	101500000000001200689	88
RE of Portion 1065 of Farm Loskop Noord 12 JS	101500000000000000000000000000000000000	T8
Portion 1204 of Farm Loskop Noord 12 15	101500000000000000000000000000000000000	98
	401202100000000002L0T	28
Portion 1064 of Farm Loskop Noord 12 15	The second secon	1/8
SL bt niejnostssy m 5 st pointog 2t bt niejnostssy m 16 st pottog to 38	\$0000\$10000000002LOT	83
	200004100000000002107	28
SL At nietnotissV msq to 8 nothoq SL At nietnotissV msq to 8 nothoq	90000110000000000000000101	18
Portion 990 of Farm Loskop Noord 12 15	06600210000000000STOL	08
Portion 991 of Farm Loskop Noord 12 15	T01S00000000001200991	64
Portion 996 of Farm Loskop Noord 12.35	T0JS0000000001200996	87
Portion 54 of Farm Klipbank 26 JS	T01S00000000000S600054	11
· · · · · · · · · · · · · · · · · · ·		94
Kleinwater Fontein 42 JS- Not clickable on planet	T0050000000000000000000000000000000000	94
Portion 47 of Farm Kilpbank 26 15	T0JS00000000000000000000000000000000000	77
RE of Farm Roolbookloof 1010 JS RE of Farm Klipbank 26 JS	0000001010000000000SL0T	73
	8450052000000000000010T	72
Portion 248 of Farm Loskop Suid 53 15		-
Portion 222 of Ferm Loskop Suid 53 JS	TC1500000000000510T	14
Portion 270 of Farm Loskop Suid 53 JS	T01S000000000005300270	02
Portion 111 of Farm Loskop Suld 53 15	T03500000000000000000000000000000000000	69
Portion 181 of Farm Loskop Suid 53 JS	T8100ES000000000Sf01	89
Portion 180 of Farm Loskop Suid 53 JS	T0150000000000010T	
RE of Portion 1 of Farm Kameeldoom 71 JS	100001700000000002L0T	99
Portion 5 of Farm Kameeldoom 71 15	\$00001700000000002t0T	99
Portion 7 of Farm Kameeldoom 11	7000017000000000002L0T	19
RE of Portion 8 of Farm Kameeldoom 71 JS	10JS000000000000100008	63
Portion 20 of Farm Kameeldoom 71 JS	T0JS000000000001100020	79
RE of Portion 9 of Farm Kameeldoom 11 JS	E00001700000000002L0T	19
Portion 10 of Farm Kameeldoom 71 JS	0100017000000000002L0T	09
Portion 57 of Farm Loskop Suid 53 15	T01S0000000000000000000T0T	69
RE of Farm Kameeldoorn 71.15	T0JS000000000000002L07T	89
Portion 431 of Farm Loskop Suid 53 JS	T0JS0000000000005300431	49
Portion 63 of Farm Loskop Suid 53 JS	£9000530000000000101	99
RE of Farm Loskop Suid 53 JS	T0JS00000000000030000	99
Portion 64 of Farm Loskop Suid 53 JS	The state of the s	79
Portion 174 of Farm Loskop Suid 53 JS	▶₹10052000000000000000	63
21.52 bing godge I mis 3 to AT f gold of	72100120000000000	
Polition 5 to Farm Lagges mins 1 to 2 nothog	2000037000000000002L0T	25
RE of Portion 3 of Farm Laagersdrift 76 JS	£00000000000000000SL0T	13
RE of Portion 2 of Farm Laggersdrift 76.15	Z00000970000000000002L0T	09
Portion 4 of Farm Lasgersdrift 75	P00009T00000000000L0T	61
Portion 6 of Farm Laagersdrift 76 15	9000097000000000002L0T	81
Portion 1 of Farm Ringer 73	T0150000000000000010T	
Portion 3 of Farm Ringer 73.15	£0000£70000000002L0T	91
RE of Farm Ringer 73 JS		91
Portion 5 of Farm Zeekoegat 115 J5	TOIS00000000000005L0T	bļ
Property Description	21 Digit Code	101

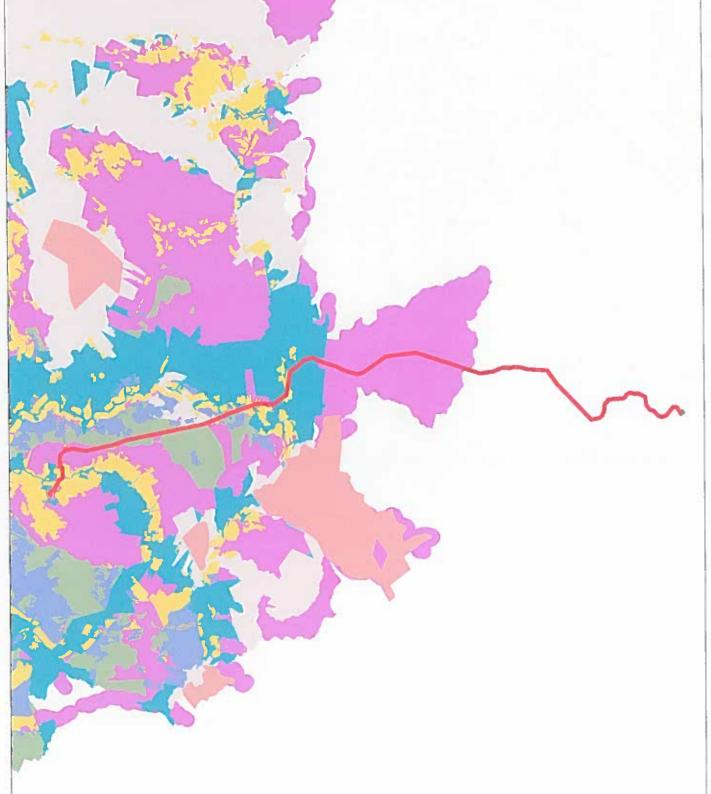
APPENDIX 6
PROJECT MAP

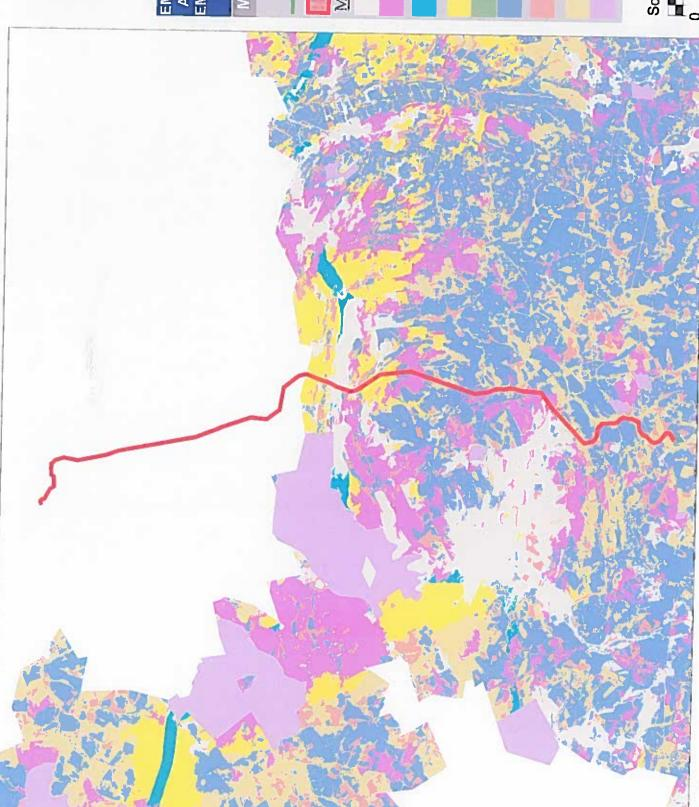






Scale 1:500000







EMKHIWENI SUBSTATION AND 400KV LINE FROM EMKHIWENI SUBSTATION TO SILIMELA

pumalanga BSP Map Legend

Proposed Substation

55m Servitude

CBA Irreplaceable

CBA Optimal

ESA Landscape corridor


ESA Local corridor


ESA Species Specific

Moderately modified-Old lands Heavily modified

Other Natural Areas Protected Areas

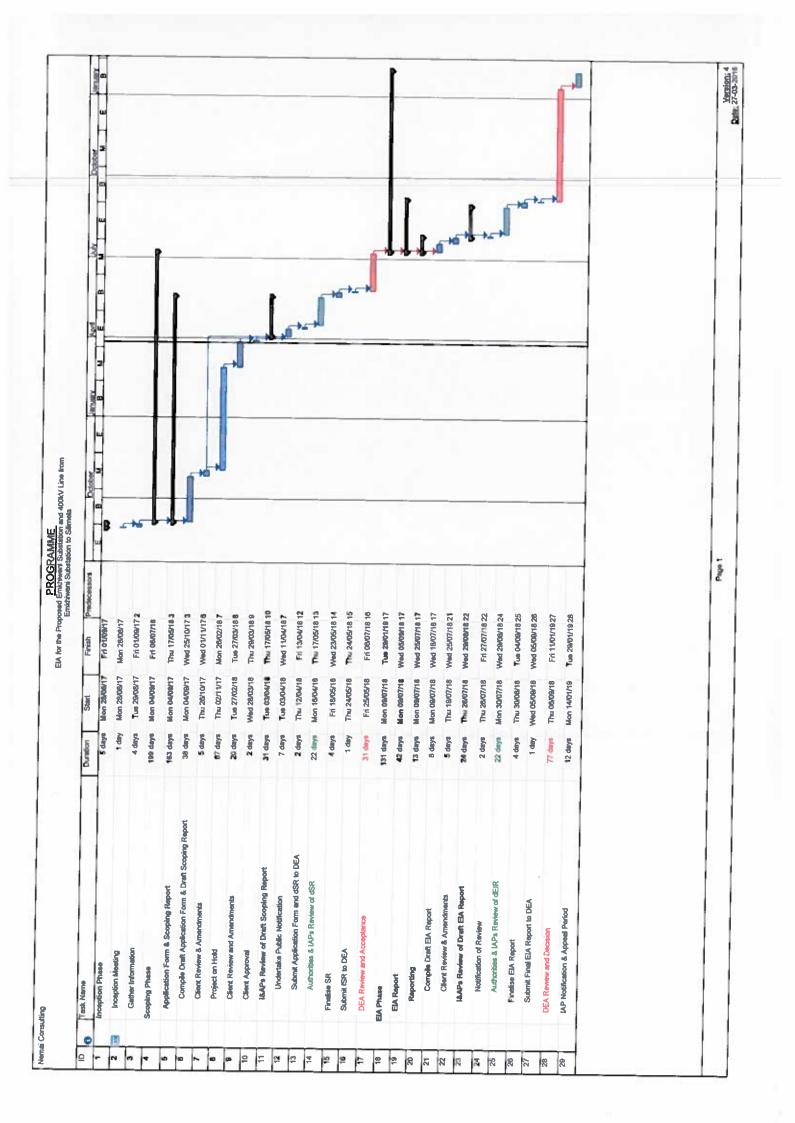







APPENDIX 7 PROJECT SCHEDULE







APPENDIX 8 DECLARATION OF THE APPLICANT

I, Annah Kawadza, declare that -

- I am, or represent¹, the applicant in this application;
- I have appointed an Environmental Assessment Practitioner (EAP) to act as the independent EAP for this application / have obtained exemption from the requirement to obtain an EAP2;
- I will take all reasonable steps to verify whether the EAP and specialist/s appointed are independent and have expertise in conducting environmental impact assessments or undertaking specialist work as required, including knowledge of the Act, the EIA Regulations and any guidelines that have relevance to the proposed activity;
- I will provide the EAP and the competent authority with access to all information at my disposal that is relevant to the application:
- I will be responsible for the costs incurred in complying with the Regulations, including but not limited to -
 - · costs incurred in connection with the appointment of the EAP or any person contracted by the
 - costs incurred in respect of the undertaking of any process required in terms of the Regulations;
 - costs in respect of any fee prescribed by the Minister or MEC in respect of the Regulations;
 - costs in respect of specialist reviews, if the competent authority decides to recover costs; and
 - · the provision of security to ensure compliance with conditions attached to an environmental authorisation, should it be required by the competent authority;
- I will inform all registered interested and affected parties of any suspension of the application as well as of any decisions taken by the competent authority in this regard;
- I am responsible for complying with the conditions of any environmental authorisation issued by the competent authority;
- I hereby indemnify the Government of the Republic of South Africa, the competent authority and all its officers, agents and employees, from any liability arising out of the content of any report, any procedure or any action which the applicant or EAP is responsible for in terms of these Regulations:
- I will not hold the competent authority responsible for any costs that may be incurred by the applicant in proceeding with an activity prior to obtaining an environmental authorisation or prior to an appeal being decided in terms of these Regulations;
- I will perform all obligations as expected from an applicant in terms of the Regulations;
- all the particulars furnished by me in this form are true and correct; and
- I am aware of what constitutes an offence in terms of Regulation 48 and that a person convicted of an offence in terms of Regulation 48(1) is liable to the penalties as contemplated in section 49B of
- I am aware that in terms of Section 24F of the National Environmental Management Act, Act No 107 of 1998, as amended, that no listed activity may commence prior to an environmental authorisation being granted by the Competent Authority.

Signature of the applicant/ Signature on behalf of the applicant

Eskom Holdings SOC Ltd

Name of company (if applicable)

29 March 2018

Date:

not sign on behalf of an applicant.

¹ If this is signed on behalf of the applicant, proof of such authority from the applicant must be attached. If the applicant is a juristic person, a signature on behalf of the applicant is required as well as proof of such authority. If exemption is obtained from appointing an EAP, the responsibilities of an EAP will automatically apply to the person conducting the environmental impact assessment in terms of the Regulations. Only original signatures will be accepted. No scanned, copied or faxed signatures will be accepted. An EAP may



APPENDIX 9 9.1 DECLARATION OF THE EAP

 I act as the independent environmental assessment practitioner in this application; I have expertise in conducting environmental impact assessments, including knowle Regulations and any guidelines that have relevance to the proposed activity; I will comply with the Act, Regulations and all other applicable legislation; 	
 I have expertise in conducting environmental impact assessments, including knowle Regulations and any guidelines that have relevance to the proposed activity. 	
 I will perform the work relating to the application in an objective manner, even if this and findings that are not favourable to the applicant; I will take into account, to the extent possible, the matters listed in Regulation 18 of the when preparing the application and any report relating to the application; I undertake to disclose to the applicant and the competent authority all material inforpossession that reasonably has or may have the potential of influencing - any decision with respect to the application by the competent authority; and - the objectivity of an or document to be prepared by myself for submission to the competent authority, unthat information is protected by law, in which case it will be indicated that such informand will be provided to the competent authority; I will perform all obligations as expected from an environmental assessment practition the Regulations; and I am aware of what constitutes an offence in terms of Regulation 48 and that a personan offence in terms of Regulation 48 and that a personan offence in terms of Regulation 48 and that a personan offence in terms of Regulation 48 and that a personan offence in terms of Regulation 48 and that a personan offence in terms of Regulation 48 and that a personan offence in terms of Regulation 48 and that a personan offence in terms of Regulation 48 and that a personan offence in terms of Regulation 48 and that a personan offence in terms of Regulation 48 and that a personan offence in terms of Regulation 48 and that a personan offence in terms of Regulation 48 and that a personan offence in terms of Regulation 48 and that a personan offence in terms of Regulation 48 and that a personan offence in terms of Regulation 48 and that a personan offence in terms of Regulation 48 and that a personan offence in terms of Regulation 48 and that a personan offence in terms of Regulation 48 and that a personant personance in terms of Regulation 48 and that a personance in terms of Regulation 48 and tha	results in view the Regulation rmation in my on to be taken by report, plan less access to nation exists oner in terms o
Disclosure of Vested Interest (delete whichever is not applicable)	
 I do not have and will not have any vested interest (either business, financial, personathe proposed activity proceeding other than remuneration for work performed in terms Regulations; 	al or other) in s of the
 I have a vested interest in the proposed activity proceeding, such vested interest being 	g :
Kar	

03/04/2018 Date

Name of company:

NEMAI CONSULTING



APPENDIX 9 9.2 UNDERTAKING UNDER OATH/ AFFIRMATION

1, KRISTY ROCKRISON	swear under oath / affirm that all the information				
submitted or to be submitted for the purposes of this application is true and correct.					
Know					
Signature of the environmental assessment pract	itioner				
Nemal CONSTITUTE					
Name of company					
03/04/2018					
Date					
10					
Signature of the commissions of call					
Signature of the commissioner of oaths					
electro to					
Date					
	CERTIFIED A TRUE COPY OF THE ORIGINAL DOCUMENT				
	GESERTIFISEER 'N WARE AFSKRIF VAN OORSPHONKLIKE DOKUMENT				
	BRENDA PERUMAL				
	MALANI PADAYACHEE AND ASSOCIATES (PTY) LTD REG No: 1997-009813/07				
	JOHANNESBURG NORTH MAGISTERIAL DISTRICT				
	HANDBURG BEF No: 12 04/2016				
	EX OFFICIO COMMISSIONER OF GATHS				
	SIGNAD II KAN				
	DAN DAIDM				

